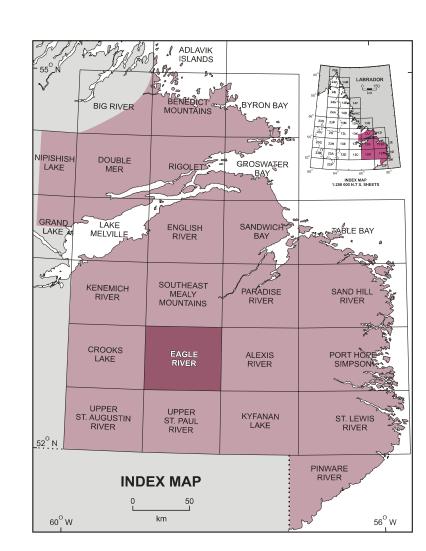
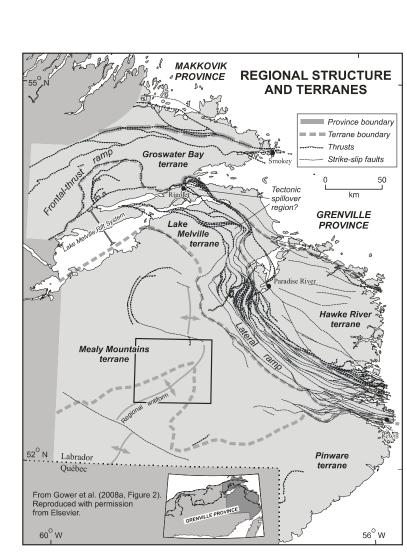
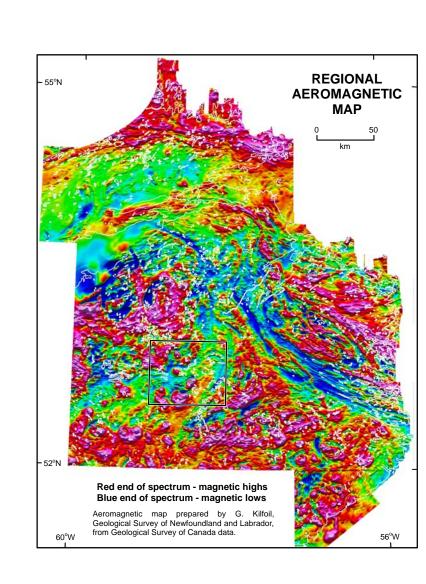

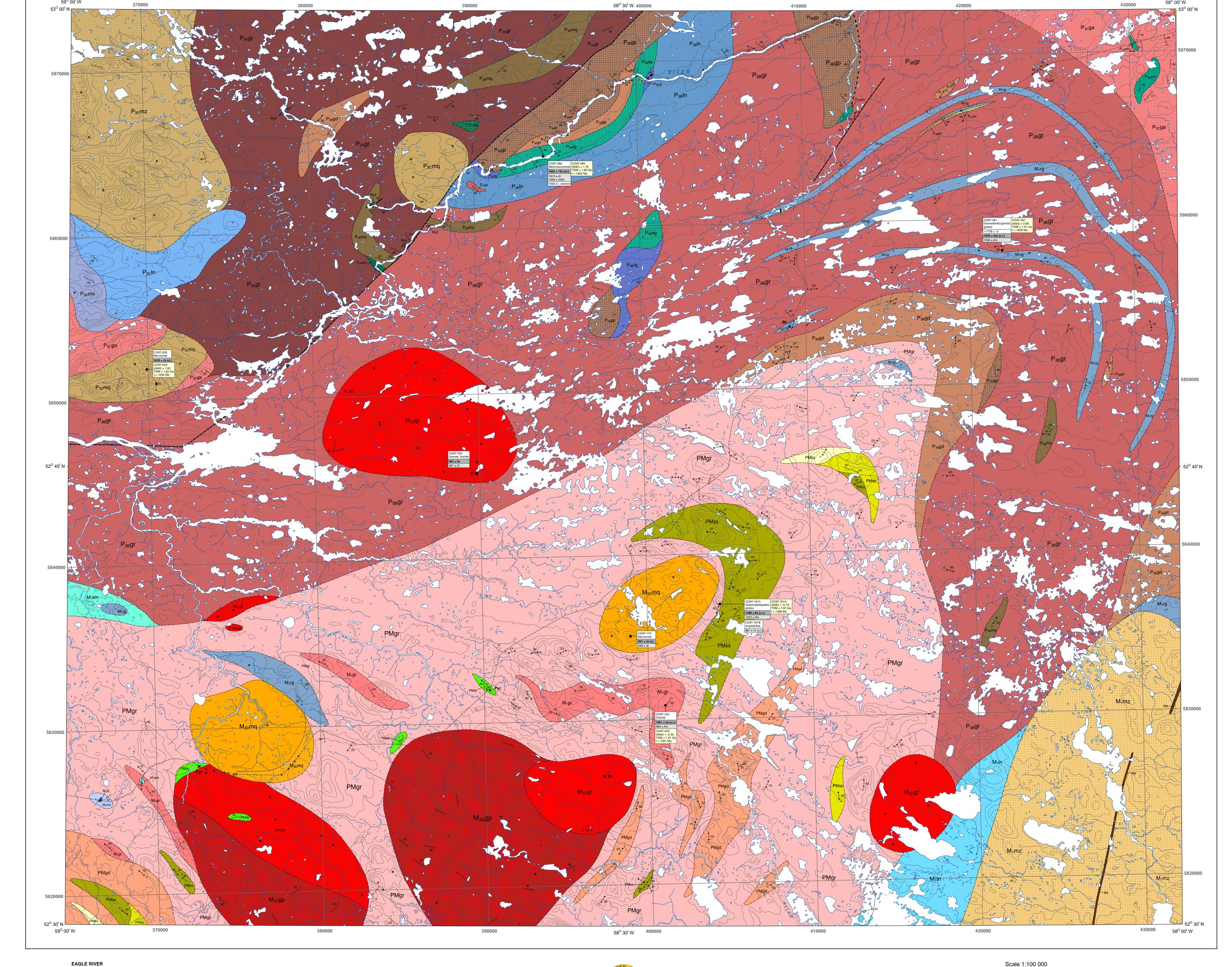
NATURAL RESOURCES











A preliminary coloured version of this map appeared page-size, together with a report based on data collected during the 1997 field season (Gower, 1998), but additional data were collected in subsequent visits, especially during mapping by C.F. Gower in 2007 and 2008 along Highway 510. The present map also incorporates field data collected by Eade (1962), making use of

original field notes recorded by K.E. Eade and assistants. The map is augmented by follow-up examination of stained slabs, petrographic thin sections, and whole-rock geochemical analyses. U-Pb geochronological results (Gower et al., 2008b), and Nd-Sm isotopic data (R.A. Creaser, unpublished - see digital database) are also shown. Localities designated as mineral occurrences are based on observations made during the 1997 field season (see Mineral Occurrence Table; current to 2009).

Since the preliminary report, there has been minor re-interpretation and redefinition of geological boundaries and units, mostly resulting from additional data obtained during road construction. Other changes result from a compilation approach applied to the whole of eastern Labrador, and from integration with data from adjacent map areas. Data station locations are based on GPSsupported readings. Geological boundaries are poorly controlled, being positioned from outcrop data and extrapolated using structural observations, regional aeromagnetic data and topographic trends

As is characteristic of metamorphic and plutonic terranes, individual outcrops are typically very complex, and commonly embody several different rock types. Generally, the unit polygon depicted is based on what was judged to be the dominant rock type present, but this approach was not universally followed, due to the exigencies of specific situations, such as the need to emphasize minor rock types deemed to have high significance. All rock types recorded from any individual outcrop may be determined by consulting the 'Unit designator' string for that locality given in the digital database. The user is alerted to the fact that, in the digital database, no attempt has been made to reconcile rock names applied to field outcrops, versus those applied to stained slabs, or petrographic thin sections. Differences may be due to subsequent, more refined identifications, but other reasons may apply, such the sample (or thin section) not being representative of its source material. Unit designator and polygon labels applied are based on an awareness of such factors.

## REFERENCES

1962: Geology, Battle Harbour - Cartwright, coast of Labrador, Newfoundland. Geological Survey of Canada, Map 22-1962.

1998: Geology of the upper Eagle River map region, Grenville Province, southeast Labrador. In Current Research. Newfoundland Department of Mines and Energy, Geological Survey Branch, Report 98-1, pages 125-141. Gower, C.F., Kamo, S. and Krogh, T.E. 2008a: Indentor tectonism in the eastern Grenville Province. Precambrian Research, Volume 167, pages 201-212.

Gower, C.F., Kamo, S., Kwok, K. and Krogh, T.E. 2008b: Proterozoic southward accretion and Grenvillian orogenesis in the interior Grenville Province in eastern Labrador; evidence from U-Pb geochronological investigations. Precambrian Research, Volume 165, pages 61-95.

Recommended citation Gower, C.F., 2010: Geology of the Eagle River area (NTS sheets 13B/09, 10, 15 and 16), southeastern Labrador. Geological Survey, Mines Branch, Department of Natural Resources, Government of Newfoundland and Labrador, Map 2010-18, Open File Geological cartography by T. Paltanavage, Cartographic Unit, Department of Natural Resources.

Digital NTS base maps (NTS 13B/09, 10, 15 and 16) used for this map are available from Surveys and Mapping Branch, Natural Magnetic declination at the centre of the map at the start of 2010 was 22° 21' W. Elevations are in metres above sea level. Contour interval is 20 metres. UTM (Universal Transverse Mercator) Grid Zone 21, NAD (North American Datum) 27.

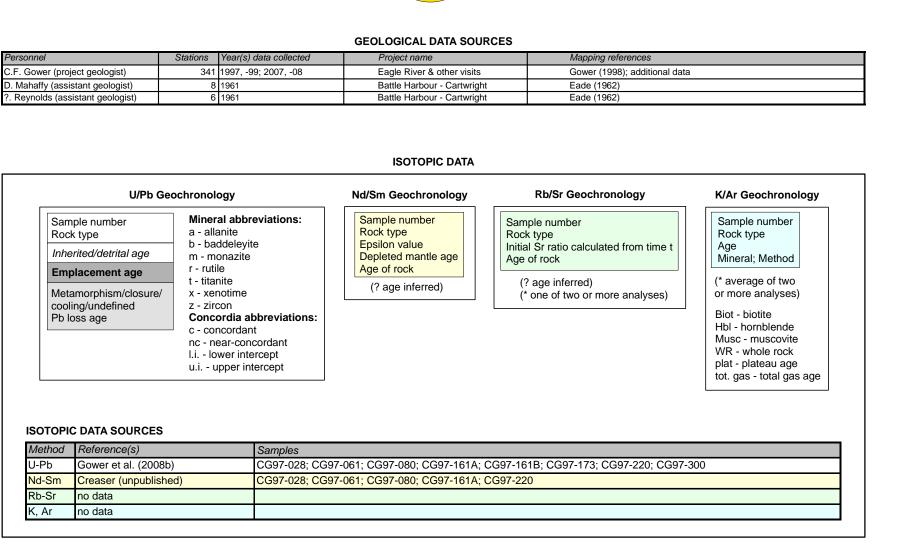
Dr. C.F. Gower, Geological Survey, Mines Branch, Department of Natural Resources, Government of Newfoundland and Labrador, P.O. Box 8700, St. John's, NL, A1B 4J6, Canada. Email: cgower@gov.nl.ca. Copies of this map may be obtained from the Geoscience Publications and Information Section, Geological Survey, Mines Branch, Department of Natural Resources, Government of Newfoundland and Labrador, P.O. Box 8700, St. John's, NL, A1B 4J6, Canada. Email: pub@gov.nl.ca.

NOTE: Map 2010-18 is one of twenty-five maps on the geology of the Grenville Province in eastern Labrador and adjacent eastern Makkovik Province produced by the Geological Survey, Mines Branch, Department of Natural Resources, Government of Newfoundland and Labrador.

Mines Branch website: http://www.nr.gov.nl.ca/nr/mines/index.html. NOTE: The purchaser agrees not to provide a digital reproduction or copy of this product to a third party. Derivative products

should acknowledge the source of the data. DISCLAIMER: The Geological Survey, a division of the Department of Natural Resources (the "authors and publishers"), retain the sole right to the original data and information found in any product produced. The authors and publishers assume no legal liability or responsibility for any alterations, changes or misrepresentations made by third parties with respect to these products or the original data. Furthermore, the Geological Survey assumes no liability with respect to digital reproductions or copies of original products or for derivative products made by third parties. Please consult with the Geological Survey in order to ensure originality and correctness of data and/or products.

Inventory No.	Map label	Status	Easting	Northing	Reference
013B/10/FI 001	FI	Indication	389799	5845171	GSNL (field notes; CG97-300)
013B/10/Mic001	Bt	Indication	397206	5826616	GSNL (field notes; CG97-244)
013B/10/Pyr001	Pyr	Indication	390353	5831999	GSNL (field notes; CG08-048)
013B/10/Pyr002	Pyr	Indication	372581	5827734	GSNL (field notes; CG08-063)
013B/15/FI 001	FI	Indication	381959	5850335	GSNL (field notes; CG97-179)
013B/15/Pyr001	Pyr	Indication	391112	5863627	GSNL (field notes; CG97-075)
013B/16/Mic001	Bt	Indication	409010	5853710	GSNL (field notes; CG07-022)
013B/16/Pyr001	Pyr	Indication	400705	5868959	GSNL (field notes; CG97-090)



### MINERAL OCCURRENCE ABBREVIATIONS Biotite Copper Iron Feldspar Fluorite Garnet Ilmenite Limestone Magnetite Molybdenite Muscovite Nepheline Nickel Lead Paladium Pyrrhotite Platinum Pyrite Silica Dimension stone Vanadium Occurrence reported but validity suspect All mineral occurrence and structural symbols do not appear on each map. Vertical structures use 90° dip value. \* Generation of structure only applicable

at observation site.

## Normal fault ..... Strike-slip fault .. Thrust fault ..... ..... Normal fault reactivating thrust ...... \_\_\_\_ Fold axial plane (1st, 2nd, 3rd generation)\* ...... S-fold axis (1st generation) ...... Z-fold axis (1st generation) ....... Dyke (affinity unspecified) ....... Fault (sense of movement unknown, dextral, sinistral, normal) ...... Linear fabric (1st, 2nd, 3rd generation)\* ..... ······· Fold axis (1st, 2nd, 3rd generation)\* ..... Geological data station..... Geological data station (no fabric measured) ....... Bedding (tops known, unknown) ..... Foliation (1st, 2nd, 3rd generation)\* ..... Gneissosity (1st, 2nd generation)\* ..... ..... Igneous layering (tops known, unknown) .....

Shear zone (sense of movement unknown, dextral,

········· | <del>--</del> | <del>--</del> | <del>--</del> |

sinistral, reverse) ......

Mineral occurrence ......

Geochronology location ......

SYMBOLS

Kilometres

Geological contact ...

## MAP 2010-18 OPEN FILE 013B/0028 GEOLOGY OF THE EAGLE RIVER AREA (NTS SHEETS 13B/09, 10, 15 & 16) SOUTHEASTERN LABRADOR

LATE PALEOPROTEROZOIC (P<sub>3</sub> 1800 – 1600 Ma) LATE LABRADORIAN GRANITOID INTRUSIONS (P<sub>3C</sub> 1660 – 1600 Ma) Dd / Sandwich Bay and Battle Harbour dykes e.g., Paradise Arm intrusion and Hawke Bay intrusive suite

> P<sub>3c</sub>dr P<sub>3c</sub>ga P<sub>3c</sub>gd P<sub>3c</sub>gp P<sub>3c</sub>gr P<sub>3c</sub>mn P<sub>3c</sub>mq P<sub>3c</sub>mz P<sub>3c</sub>y P<sub>3C</sub>dr Diorite, quartz diorite and tonalite; locally grading into leucogabbronorite

P<sub>3C</sub>ga Alkali-feldspar granite, granite and quartz syenite forming discrete plutons

P<sub>3C</sub>gd Granite to granodiorite forming discrete unmigmatized plutons

P<sub>3C</sub>gp Megacrystic/porphyritic granite to granodiorite

NCLc Lighthouse Cove Formation P<sub>3C</sub>gr Granite and minor alkali-feldspar granite

NCBa: Bateau Formation P<sub>3C</sub>mn Monzonorite and monzogabbro NEOPROTEROZOIC NDm: NGi: NSb P<sub>3C</sub>mq Quartz monzonite, including rare quartz syenite

> P<sub>3C</sub>mz Monzonite, including minor syenite P<sub>3C</sub>yq Syenite to quartz syenite forming discrete plutons

> > P<sub>3C</sub>d Unnamed mafic dykes

LATE LABRADORIAN ANORTHOSITIC AND MAFIC INTRUSIONS (P<sub>3C</sub> 1660 – 1600 Ma) e.g., White Bear Arm complex and Sand Hill Big Pond intrusion

cag P<sub>3C</sub>am P<sub>3C</sub>an P<sub>3C</sub>rg P<sub>3C</sub>ln P<sub>3C</sub>lt P<sub>3C</sub>um P<sub>3c</sub>ag Weakly to markedly foliated mafic granulite, plus leucocratic and melanocratic variants

P<sub>3C</sub>am Weakly to markedly foliated amphibolite, plus leucocratic and melanocratic variants

EARLY LABRADORIAN MAFIC AND ASSOCIATED ROCKS (P<sub>3B</sub> 1710 – 1660 Ma)

P<sub>3B</sub>ag Weakly foliated to gneissic amphibolite and mafic granulite, plus leucocratic and

P<sub>3B</sub>In Weakly foliated to gneissic leucogabbronorite and leucogabbro; coronitic locally

P<sub>3B</sub>um Massive, weakly or strongly foliated ultramafic rocks, commonly layered and locally

EARLY LABRADORIAN GRANITOID AND ASSOCIATED ROCKS (ca. 1678 and 1671 Ma)

P<sub>3B</sub>gd Foliated to gneissic granodiorite and compositionally equivalent well-banded gneiss

P<sub>3B</sub>gp Foliated to gneissic megacrystic/porphyritic granitoid rocks, augen gneiss

P<sub>3B</sub>dr Foliated to gneissic diorite to quartz diorite, and compositionally equivalent well-banded gneiss;

P<sub>3B</sub>gr Foliated to gneissic granite and alkali-feldspar granite, and compositionally equivalent well-

P<sub>3B</sub>mz Foliated to gneissic monzonite and monzodiorite, and compositionally equivalent well-banded

P<sub>3A</sub>dr Foliated to gneissic diorite to quartz diorite, and compositionally equivalent well-banded gneiss

P<sub>3A</sub>gr Foliated to gneissic granite and alkali-feldspar granite, and compositionally equivalent well-

P<sub>3A</sub>In Foliated to gneissic leucogabbronorite, and compositionally equivalent well-banded gneiss

P<sub>3A</sub>ss Quartz-feldspar psammitic schist and gneiss; medium grained and commonly rusty-weathering

P<sub>3A</sub>sx Metasedimentary diatexite; coarse grained to pegmatitic and characteristically white-weathering

P<sub>3A</sub>vf Fine- to medium-grained, banded quartzofeldspathic rocks; locally have lensoid shapes, possibly

P<sub>3A</sub>vm Fine- to medium-grained, banded amphibolite containing quartz-feldspar layers and calc-silicate

P<sub>2C</sub>dr Foliated to gneissic diorite to quartz diorite, and compositionally equivalent well-banded gneiss

Foliated to gneissic granite and alkali-feldspar granite, and compositionally equivalent well-banded

P<sub>2C</sub>gd Foliated to gneissic granodiorite and compositionally equivalent well-banded gneiss

P<sub>2C</sub>mq Foliated to gneissic quartz monzonite, grading into diorite or syenite, and compositionally

P<sub>2C</sub>mz Foliated to gneissic monzonite to monzodiorite, and compositionally equivalent well-banded gneiss

P<sub>2C</sub>ya Foliated to gneissic syenite to alkali-feldspar syenite, and compositionally equivalent well-banded

P<sub>2C</sub>gp Foliated to gneissic megacrystic/porphyritic granitoid rocks, augen gneiss

P<sub>2C</sub>am Amphibolite skialiths, lenses and layers (mainly remnants of former dykes)

P<sub>2C</sub>sc Calc-silicate rocks, compositionally layered, medium grained

P<sub>2C</sub>so Conglomerate and agglomerate, partially of volcanic origin

P<sub>2C</sub>vb Volcanic breccia, angular clasts, grading into agglomerate

indicating felsic volcanoclastic protolith

pods; interpreted as mafic volcanic rocks

P<sub>2C</sub>vp Felsic volcanic porphyry interpreted to be hypabyssal

where orientation is unknown).

P<sub>2C</sub>sp Fine- to medium-grained pelitic schist and gneiss

P<sub>2C</sub>sq Quartzite, meta-arkose, thin to thick bedded

P<sub>2C</sub>rg Massive to strongly foliated gabbro and norite, commonly layered; subophitic and locally

P<sub>2C</sub>ss Quartz-feldspar psammitic schist and gneiss; medium grained and commonly rusty-weathering

P<sub>2C</sub>vf Fine- to medium-grained, banded quartzofeldspathic rocks; locally have lensoid shapes, possibly

P<sub>2C</sub>vm Fine- to medium-grained, banded amphibolite containing quartz-feldspar layers and calc-silicate

P<sub>3A</sub>gd Foliated to gneissic granodiorite and compositionally equivalent well-banded gneiss

P<sub>3A</sub>gp Foliated to gneissic megacrystic/porphyritic granitoid rocks, augen gneiss

P<sub>3A</sub>am Amphibolite skialiths, lenses and layers (mainly remnants of former dykes)

PRE-LABRADORIAN SUPRACRUSTAL ROCKS (P<sub>3A</sub> 1800 – 1710 Ma) (Age uncertain; certainly pre-1670 Ma, probably 1800 – 1770 Ma)

P<sub>3A</sub>sc Calc-silicate rocks, compositionally layered, medium grained

P<sub>3A</sub>SC P<sub>3A</sub>SP P<sub>3A</sub>SQ P<sub>3A</sub>SS P<sub>3A</sub>SX P<sub>3A</sub>Vf P<sub>3A</sub>Vm

P<sub>3A</sub>sp Fine- to medium-grained pelitic schist and gneiss

indicating felsic volcanoclastic protolith

pods; interpreted as mafic volcanic rocks

P<sub>2C</sub>ga Alkali-feldspar granite, granite and quartz syenite

equivalent well-banded gneiss

P<sub>2C</sub>yq Syenite to quartz syenite

P<sub>2C</sub>d Unnamed mafic dykes

P<sub>2C</sub>sc P<sub>2C</sub>so P<sub>2C</sub>sp P<sub>2C</sub>sq P<sub>2C</sub>ss

P<sub>2C</sub>vb P<sub>2C</sub>vf P<sub>2C</sub>vi P<sub>2C</sub>vm P<sub>2C</sub>vp

P<sub>2C</sub>vi Intermediate volcanic rocks

Sedimentary protolith

Volcanic protolith

Mafic and associated intrusive rocks

P<sub>2C</sub>dr P<sub>2C</sub>ga: P<sub>2C</sub>gd P<sub>2C</sub>gp P<sub>2C</sub>gr P<sub>2C</sub>mq P<sub>2C</sub>mz P<sub>2C</sub>ya P<sub>2C</sub>yq

MID PALEOPROTEROZOIC (P<sub>2</sub> 2100 – 1800 Ma) LATE MID PALEOPROTEROZOIC (P<sub>2C</sub> 1900 – 1800 Ma)

Granitoid and related intrusive rocks

P<sub>3A</sub>sq Quartzite, meta-arkose, thin to thick bedded

P<sub>3B</sub>mq Foliated to gneissic quartz monzonite, grading into diorite or syenite, and compositionally

P<sub>3B</sub>ya Foliated to gneissic syenite, alkali-feldspar syenite and alkali-feldspar granite, and

P<sub>3B</sub>am Amphibolite skialiths, lenses and layers (mainly remnants of former dykes)

e.g., Alexis River anorthosite (assigned here although age is uncertain)

P<sub>3B</sub>an Weakly foliated to gneissic anorthosite and leucogabbronorite

P<sub>3B</sub>mn Weakly foliated to gneissic monzonorite and monzogabbro

P<sub>3B</sub>dr | P<sub>3B</sub>gd | P<sub>3B</sub>gp | P<sub>3B</sub>gr | P<sub>3B</sub>mq | P<sub>3B</sub>mz | P<sub>3B</sub>ya | P<sub>3B</sub>am |

ag P<sub>3B</sub>an P<sub>3B</sub>ln P<sub>3B</sub>mn P<sub>3B</sub>rg P<sub>3B</sub>um

P<sub>3B</sub>rg Weakly foliated to gneissic gabbro and norite

in part derived from leucogabbronorite

showing cumulate textures

e.g., Neveisik Island and Red Island events

banded gneiss

equivalent well-banded gneiss

compositionally equivalent well-banded gneiss

PRE-LABRADORIAN GRANITOID ROCKS (P<sub>3A</sub> 1800 – 1710 Ma)

P<sub>3A</sub>ag P<sub>3A</sub>dr P<sub>3A</sub>gd P<sub>3A</sub>gg P<sub>3A</sub>gr P<sub>3A</sub>ln P<sub>3A</sub>am

P<sub>3A</sub>ag Mafic granulite skialiths, lenses and layers

melanocratic variants

P<sub>3C</sub>an Massive to strongly foliated anorthosite and leucogabbronorite P<sub>3C</sub>rg Massive to strongly foliated gabbro and norite, commonly layered; subophitic and locally

 $M_{3D}$ gp  $M_{3D}$ gr  $M_{3D}$ ln  $M_{3D}$ mn  $M_{3D}$ mq  $M_{3D}$ mz  $M_{3D}$ yq  $M_{3D}$ d  $\nearrow$ M<sub>3D</sub>gp Massive to weakly foliated megacrystic/porphyritic granite to quartz monzonite P<sub>3C</sub>In Primary textured to recrystallized leucogabbronorite and leucogabbro; coronitic locally

M<sub>3D</sub>gr Massive to weakly foliated granite to alkali-feldspar granite P<sub>3C</sub>lt Primary textured to recrystallized leucotroctolite M<sub>3D</sub>In Massive to weakly foliated leucogabbro to leuconorite P<sub>3C</sub>um Massive, weakly or strongly foliated ultramafic rocks, commonly layered and locally showing

M<sub>3D</sub>mq Massive to weakly foliated quartz monzonite; mantled feldspar textures M<sub>3D</sub>mz Massive to weakly foliated monzonite to monzodiorite

M<sub>3D</sub>yq Massive to weakly foliated syenite, quartz syenite and alkali-feldspar quartz syenite

M<sub>3D</sub>d Unnamed mafic dykes

e.g., Beaver Brook and Picton Pond pluton's M<sub>3C</sub>gr M<sub>3C</sub>in M<sub>3C</sub>mn M<sub>3C</sub>mq M<sub>3C</sub>rg M<sub>3C</sub>yq M<sub>3C</sub>d  $\nearrow$ 

EARLY POST-GRENVILLIAN INTRUSIONS (M<sub>3C</sub> ca. 985 – 975 Ma)

EARLY CAMBRIAN

Forteau Formation

NDm Double Mer Formation

NSb Sandwich Bay conglomerate

Nc Nd Nq

LATE MESOPROTEROZOIC (M<sub>3</sub> 1200 – 900 Ma)

LATE POST-GRENVILLIAN INTRUSIONS (M<sub>3D</sub> ca. 975 – 955 Ma)

M<sub>3D</sub>mn Massive to weakly foliated monzogabbro and monzonorite

NGi Gilbert arkose

Nc Clastic dykes

Nq Quartz veins

Nd Long Range dykes

e.g., Chateau Pond granite

Bradore Formation (subdivided into L'Anse-au-Clair, Crow Head and Blanc-Sablon members)

NEOPROTEROZOIC – EARLY CAMBRIAN

M<sub>3C</sub>gr Weakly to moderately foliated granite to alkali-feldspar granite

M<sub>3C</sub>ln Weakly to moderately foliated leucogabbro to leuconorite M<sub>3C</sub>mn Weakly to moderately foliated monzogabbro to monzonorite

M<sub>3C</sub>mq Weakly to moderately foliated monzonite to quartz monzonite

M<sub>3C</sub>rg Weakly to moderately foliated gabbro, norite and troctolite

M<sub>3C</sub>yq Weakly to moderately foliated syenite, quartz syenite and alkali-feldspar syenite

M<sub>3C</sub>d L'Anse-au-Diable, York Point, Gilbert Bay mafic dykes

SYN-GRENVILLIAN INTRUSIONS (M<sub>3B</sub> ca. 1085 – 985 Ma) M<sub>3B</sub>gd M<sub>3B</sub>gp M<sub>3B</sub>gr M<sub>3B</sub>yn M<sub>3B</sub>d

M<sub>3B</sub>gd Moderately to strongly foliated granodiorite to quartz diorite

M<sub>3B</sub>gp Moderately to strongly foliated megacrystic/porphyritic granodiorite to quartz diorite

M<sub>3B</sub>yn Moderately to strongly foliated aegerine- or nepheline-bearing syenite

M<sub>3B</sub>gr Moderately to strongly foliated granite to alkali-feldspar granite

M<sub>3B</sub>d Unnamed mafic dykes (Makkovik Province and adjacent Grenville Province)

PRE-GRENVILLIAN INTRUSIONS (M<sub>3A</sub> ca. 1200 – 1085 Ma)

# e.g., Gilbert Bay pluton

M<sub>3A</sub>gr Weakly to strongly foliated granite

M<sub>3A</sub>mn Weakly to strongly foliated monzonite to monzonorite MIDDLE MESOPROTEROZOIC (M<sub>2</sub> 1350 – 1200 Ma)

e.g., Upper North River intrusion

 $M_2$ gr  $M_2$ rg  $M_2$ yq  $M_2$ d  $\nearrow$ M₂gr Weakly to strongly foliated granite and alkali-feldspar granite

M<sub>2</sub>rg Weakly to strongly foliated gabbronorite (in database only - Lourdes-de-Blanc-Sablon intrusion,

M<sub>2</sub>yq Weakly to strongly foliated syenite, quartz syenite and alkali-feldspar syenite

M<sub>2</sub>d Mealy dykes

#### EARLY MESOPROTEROZOIC (M<sub>1</sub> 1600 - 1350 Ma) e.g., Upper Paradise River, Kyfanan Lake and 13B/12 intrusions, and Michael Gabbro

 $M_1$ an  $M_1$ am  $M_2$ dr  $M_3$ gp  $M_1$ gr  $M_1$ ln  $M_1$ mn  $M_1$ mq  $M_3$ mz  $M_1$ rg  $M_1$ um  $M_1$ yq  $M_2$ d  $\sim$ 

M<sub>1</sub>an Massive or weakly foliated anorthosite to leucogabbronorite, indistinctly layered in places M₁am Weakly to markedly foliated amphibolite, plus leucocratic and melanocratic variants;

granulite facies equivalents M₁dr Massive, weakly or strongly foliated diorite to amphibolite, may be metamorphic derivative

of monzodiorite or leucogabbronorite

M₁gp Moderately to strongly foliated megacrystic/porphyritic granitoid rocks M₁gr Massive, weakly or strongly foliated granite to quartz monzonite

M₁In Massive, weakly or strongly foliated leucogabbronorite and anorthositic gabbro, locally grading into gabbronorite, locally coronitic

M₁mn Moderately to strongly foliated monzonorite

M₁mq Moderately to strongly foliated monzonite to quartz monzonite

M₁mz Moderately to strongly foliated monzonite to monzodiorite

M<sub>1</sub>rg Massive to strongly foliated gabbro, norite and troctolite, commonly layered; subophitic and locally coronitic; includes recrystallized derivatives retaining igneous textures

M<sub>1</sub>um Massive, weakly or strongly foliated ultramafic rocks, commonly layered and locally showing

M₁yq Moderately to strongly foliated syenite and quartz syenite

M₁d Mafic dykes; includes Michael Gabbro

#### LATE PALEOPROTEROZOIC AND EARLY MESOPROTEROZOIC (PM 1800 – 1350 Ma) (Ages generally unknown, but ca. 1650 Ma and 1500 – 1470 Ma rocks identified) RECRYSTALLIZED IGNEOUS ROCKS

PMdr
PMgd
PMgg
PMgg
PMgg
PMgg
PMgg
PMgg
PMtn
PMgg
PMgg
PMtn
PMgg
<th

and to leucoamphibolite

PMgd Weakly to strongly foliated granite to granodiorite

PMgp Megacrystic/porphyritic recrystallized granite to quartz monzonite PMgr Medium- to coarse-grained, recrystallized weakly to strongly foliated granite and alkali-feldspar

PMIn Medium- to coarse-grained, recrystallized leuconorite, leucogabbro

PMmd Medium- to coarse-grained, recrystallized, weakly to strongly foliated, monzodiorite to monzonite

PMmq Medium- to coarse-grained, recrystallized, weakly to strongly foliated quartz monzonite

PMrg Medium- to coarse-grained, gabbro, norite and troctolite

PMtn Medium- to coarse-grained, recrystallized, weakly to strongly foliated tonalite to granodiorite

PMyq Medium- to coarse-grained, recrystallized, weakly to strongly foliated syenite, alkali-feldspar syenite and quartz syenite

PMam Amphibolite; generally thought to be derived from mafic dykes SUPRACRUSTAL ROCKS PROVISIONALLY ASSIGNED AS PITTS HARBOUR GROUP

# Sedimentary protolith

PMsc Calc-silicate rocks, compositionally layered, medium grained

PMsp Pelitic schist and gneiss

PMsq Quartzite, meta-arkose, thin to thick bedded

PMss Quartz-feldspar psammitic schist and gneiss; medium grained

PMsx Coarse-grained to pegmatitic-granitic material (diatexite), characteristically associated with psammitic gneiss and quartzite

PMvf Fine- to medium-grained, banded quartzofeldspathic rocks; locally having lensoid shapes, possibly indicating felsic volcaniclastic protolith

PMvm Fine- to medium-grained, banded amphibolite containing quartz-feldspar layers and calc-silicate

## AGE GENERALLY POORLY CONSTRAINED

Volcanic protolith

β Brittle deformation; cataclastic rocks, pseudotacholite

pods; interpreted as mafic volcanic rocks

δ Ductile deformation; mylonite, straight gneiss AGE GENERALLY POORLY CONSTRAINED

> f Aplite, microgranite (felsite) k Carbonate vein

f k p q

p Pegmatite q Quartz vein

1. Legend is common to all maps (Map 2010-01 to Map 2010-25), but all units do not appear on every map. 2. Uncoloured units do not appear as polygons on maps, but are in unit-designator strings in database. 3. Some mafic dykes also shown as polygons (especially

NOTES